



Introduction to the German case study region

Franziska Lengerer, Annett Steinführer



2nd project meeting Osterode am Harz November 20-22, 2019 Sources: LPV Göttingen e.V. 2018, Mathias Dingerdissen, Franziska Lengerer

Case study district: Landkreis Göttingen in Lower Saxony





Case study district: Landkreis Göttingen in Lower Saxony

Two separate Landkreise (districts) until 2016

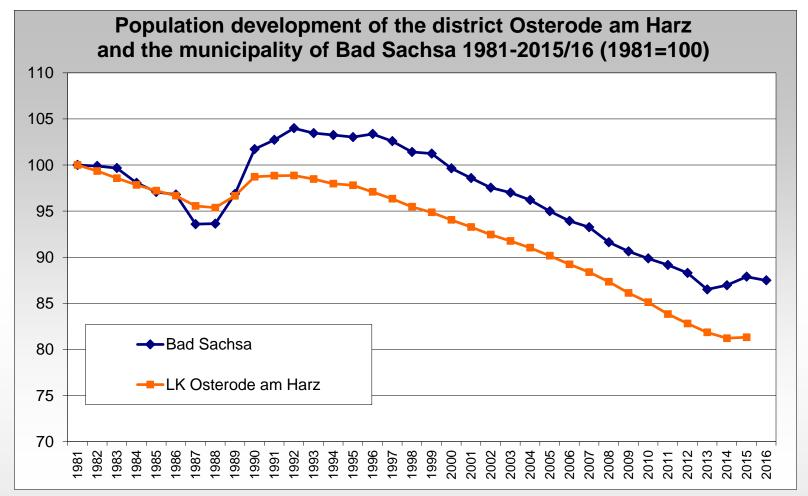
- 45 municipalities with between 400 and 24,000 inhabitants (+ City of Göttingen: 120,000 inhabitants)
- Population density:
 LK Göttingen (new):
 187 persons/km²
 LK Göttingen (old):
 228 persons/km²
 LK Osterode (old):
 116 persons/km²



Source: https://www.landkreisgoettingen.de



Case study district: population development in the past decades



Source: LSN Online 2019. URL: https://www1.nls.niedersachsen.de/statistik/default.asp



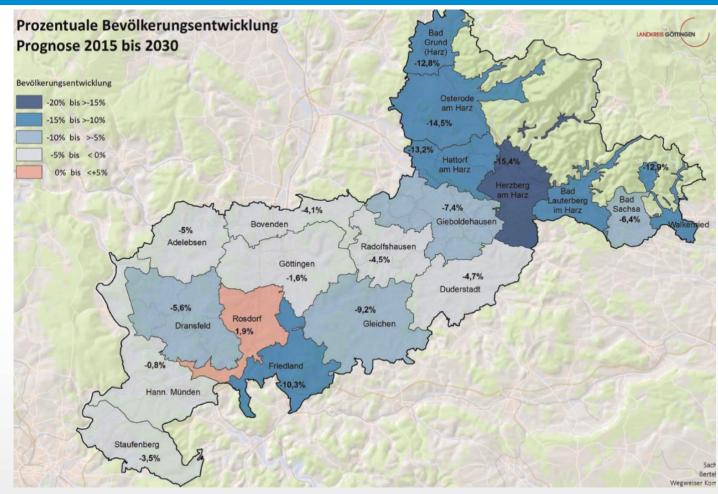
Case study district: recent population development

	Population development 2011-2015
Germany	2.3
Western Germany	2.5
Eastern Germany	1.4
Göttingen	3.1
Osterode am Harz	-3.0

Source: INKAR 2019. URL: https://www.inkar.de/



Population projection 2015-2030 (change in %)

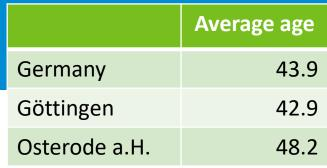


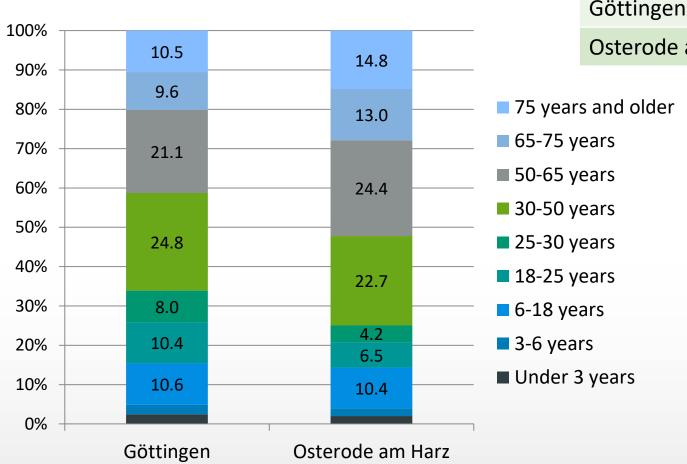
Source: ILS 2018, p. 27.

URL: https://www.ils-forschung.de/files_publikationen/pdfs/20180718_daseinsvorsorgeatlas_go_klein.pdf



Age structure in 2015





Data source: INKAR 2019. URL: https://www.inkar.de/



Main regional centre: town of Osterode am Harz

Population

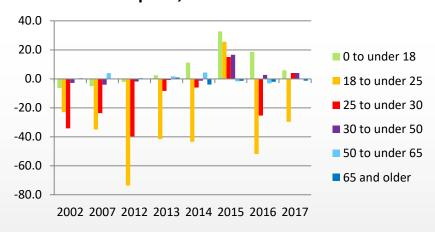
Page 8

1989: 26,714 • 1999: 26,024 • 2009: 23,675

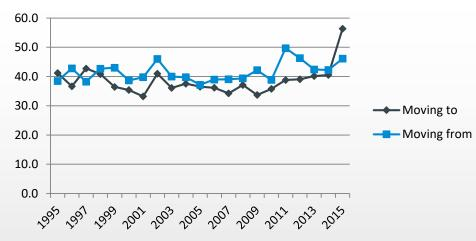
2017: 21,671 inhabitants



Migration balance 2002-2017 per 1,000 inhabitants



Persons moving to and from Osterode am Harz 1995-2015 per 1,000 inhabitants





Main regional centre: town of Osterode am Harz

WIRTSCHAFT LANDFLUCHT

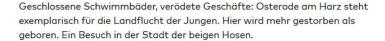
Diese deutsche Stadt stirbt am schnellsten

Veröffentlicht am 20.08.2015 | Lesedauer: 6 Minuten

Von Valentin Frimmer

Quelle: dpa/spf jol





German case study region



Case study region



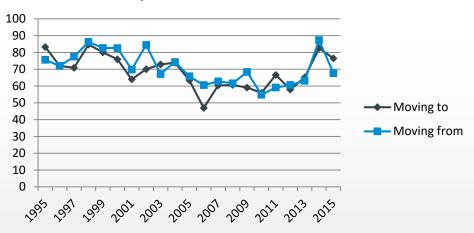


Walkenried with 2 of our case study villages

- Walkenried (2,195 inhabitants in 2018)
- Zorge (983 inhabitants in 2018)
- Wieda (1,242 inhabitants in 2018)

- Population density in 2017:
 212 persons per km²
- **Population development** 2011-2015: -5.6%

Persons moving to and from Walkenried 1995-2015 per 1,000 inhabitants




Data sources: INKAR 2019. URL: https://www.inkar.de/

Landkreis Göttingen 2019. URL: https://www.landkreisgoettingen.de/



Village 1: Zorge



Village 2: Wieda





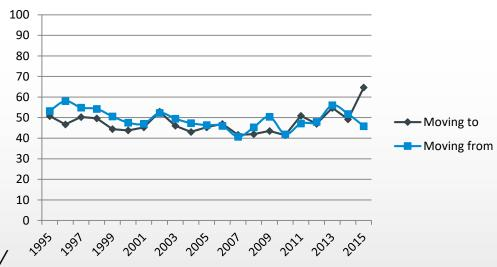
Sources: Mathias Dingerdissen; www.walkenried-tourismus.de



Bad Lauterberg with 2 of our case study villages

- Bad Lauterberg (6,777 inhabitants in 2018)
- Barbis (2,510 inhabitants in 2018)
- Bartolfelde (748 inhabitants in 2018)
- Osterhagen (663 inhabitants in 2018)
- Population density in 2017:
 250 persons/km²
- Population development 2011-2015: -3.0%

Persons moving to and from Bad Lauterberg 1995-2015 per 1,000 inhabitants



Data sources: INKAR 2019. URL: https://www.inkar.de/

Landkreis Göttingen 2019. URL: https://www.landkreisgoettingen.de/



Village 3: Bartolfelde



The company *Schierker Feuerstein* produces regionally well-known schnapps.

Source: Franziska Lengerer

Village 4: Osterhagen



Source: Mathias Dingerdissen



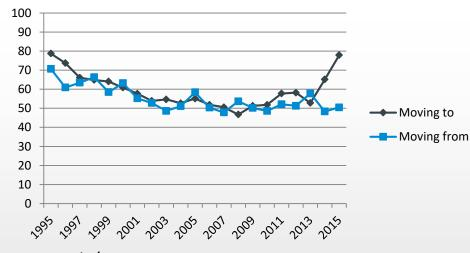
Bad Sachsa with 3 of our case study villages

- Bad Sachsa (7.392 inhabitants in 2018)
- Neuhof (623 inhabitants in 2018)
- Steina (685 inhabitants in 2018)
- Tettenborn and Tettenborn Kolonie (594 inhabitants in 2018)
- Population density in 2017:
 250 persons/km²
- Population development 2011-2015: -3.0%

Data sources: INKAR 2019. URL: https://www.inkar.de/

Landkreis Göttingen 2019. URL: https://www.landkreisgoettingen.de/

Persons moving to and from Bad Sachsa 1995-2015 per 1,000 inhabitants



Village 5: Steina





Source: Harz Studie



Village 6: Neuhof



Source: Harz-Studie



Village 7: Tettenborn





Sources: Franziska Lengerer, Alexandra Tautz



The village's equipment (past and present): the example of Tettenborn (source: Steinführer et al. 2012, updated)

Facility Existed when? Today

	Facility	Existed when?	Today
Transport	Train connection	(station) 1869–1976	Ħ
	Bus connection	Since ?	✓
Technical	Electricity	Since 1913	✓
infrastructure	Telephone connection	1913–1920 (public), private ones since 1960s	✓
	Water pipeline	Since 1933/34	✓
	Sewage system (pump station)	Since 1994/95	✓
	Internet	16 MBit/s since 2012	✓
Cultural offers	Community centre	(since 1972; = former school building)	✓
	Border museum	1992-2016 (moved to Bad Sachsa)	_
	Pub 1	Since ?	✓
	Pubs 2–5	Last one closed down in 1980s	_
	Youth and qualification centre	Since 1983	✓
	Parish hall	Since 1962	✓
Education	Grammar school	Before 1820 until 1972	_
Supply and	Grocery stores 1–4	Closed down in 1980s/2000s; last: 2002	-
services	Bakeries 1–3, butcheries 1–2	Until ?	##
	Greengrocery 1–2	(1: 1957–1960) (2: until ?)	_
	Branch bank	Until ?	_
	Post office	1940s until 1995	_
Child care	Kindergarten (parent initiative)	2002–2010	_
Medical care	General practitioner	Ever existed?	_
Public safety	Voluntary firefighters	Since ca. 1830 (partly obligatory service)	✓
	Police	Until mid-1960s	_
Public	Local government	Until 1972	_
administration	Customs facilities	Until ?	_